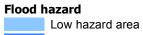




Hinchinbrook Shire Planning Scheme Flood Hazard Overlay



Medium hazard area
High hazard area

Cadastre

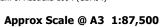
Local government boundary

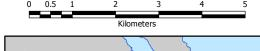
DCDB Hinchinbrook Shire Council

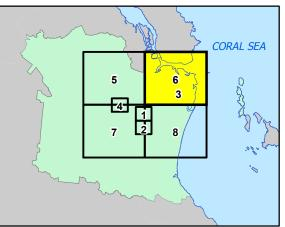
Waterway or waterbody

While every care is taken to ensure the accuracy of this product, Hinchinbrook Shire Council makes no representations or warranties about the accuracy, reliability, completeness or suitability for any particular purpose and disclaims all responsibility and all liability (including without limitation, liability in negligence) for all expenses, losses, damages (including indirect or consequential damage) and costs you may incur as a result of the product being inaccurate or incomplete in any way or for any reason.

© Hinchinbrook Shire Council 2018 Gazettal Date: 1 June 2018 QPP Version: 4.0 Geocentric Datum of Australia 1994 (GDA94)







Overlay Map - OM-04.6